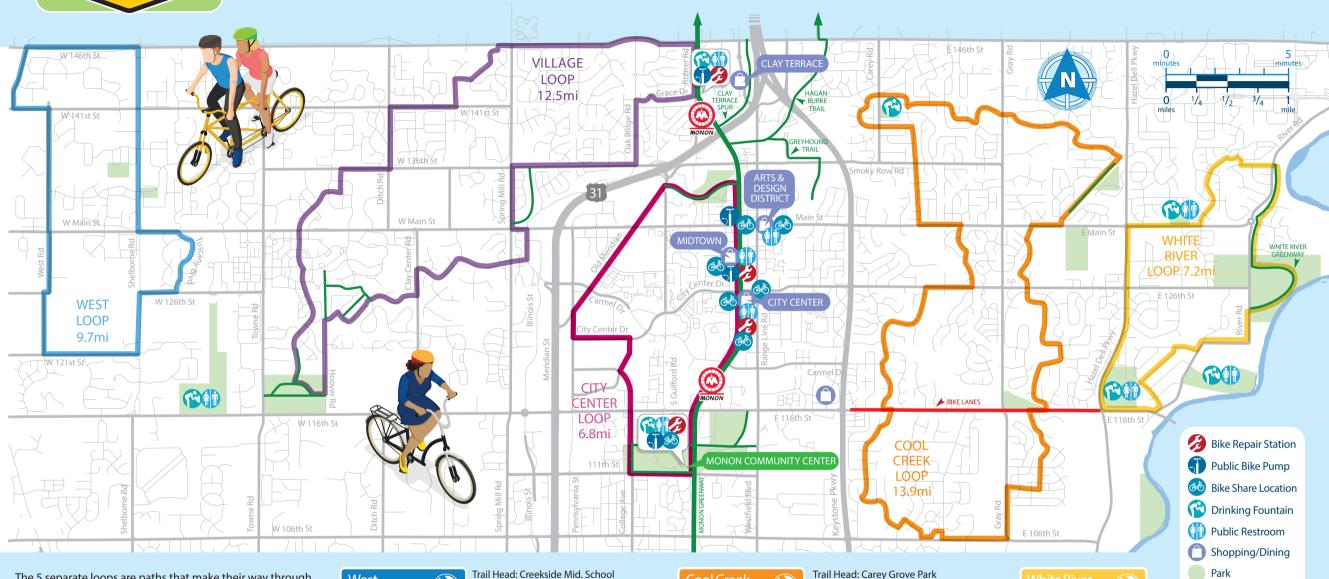
**CARMEL ACCESS BIKEWAY LOOPS** 





The 5 separate loops are paths that make their way through neighborhoods and along various multi-use paths. The loops are geared primarily

to casual riders. Each loop is marked along the way with color-coded signs.

Ψ

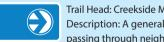
North Hospita

KE CARMEI WW.BIKECARMEL.com

You will also see color-coded circular arrows inlaid into the street that telling riders they are on the correct path. Traffic on the loops is intended to flow counter clockwise. Look for

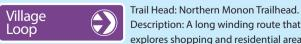


signs that indicate landmarks and points of interest along the path. Each loop offers its own unique riding experience by highlighting different areas within Carmel.



Trail Head: Creekside Mid. School Description: A generally flat, easy ride passing through neighborhoods &

schools. Points of Interest: College Wood Elementary, Creekside Middle School, West Clay Elementary and Carmel Dad's Club Fields.



West

Loop

Description: A long winding route that explores shopping and residential areas in and around West Clay. Points of Interest: Monon Greenway, Our

Lady of Mount Carmel, Village of West Clay and Coxhall Park.

Look for bike racks in parks and public spaces!



Trail Head: Carey Grove Park Description: The longest loop will take you through neigh-



borhoods and along city streets. Points of Interest: Carey Grove Park, Mohawk Trails Elementary, Flowing Well Park, Clay Middle School, Cherry Tree Trail and Cherry Tree Park.



Trail Head: Carmel City Hall Description: A short but exciting ride that follows the Monon Greenway

through the heart of Carmel and offers access to all the City's main features. Points of Interest: City Hall, Monon Greenway, City Center/The Palladium/ Center Green, Midtown, Arts & Design District/Old Town, Meadowlark Park, Old Meridian, Central Park and Monon Community Center.

Trail Head: River Heritage Park

Description: This beautiful and scenic trail wanders along the White River and through several East Side parks. Points of Interest: River Heritage Park, River Rd Park, White River Greenway, White River Wildflower Area, Inlow Park, Hazel Dell Pkwy and Founders Park.



**GET THE APP!** Search for Bike Carmel in your app store!

Visit www.BikeCarmel.com

Off-Street Trail